







U.S. Coral Reef Task Force, Enforcement Working Group

Steven Tucker, USCG
Judy Harvey, USDOJ
With assistance from Carey Morshige (AIC),
Jason Phlibotte (NOAA PIRO) and many agency
and jurisdiction representatives.

Out of the Gate, Ground Rules:

Assumptions

Enforcement in Jurisdictions would benefit from:

- Additional Staff
- Augmented patrol and surveillance capabilities
- Increased Admin and Operational budgets
- Avoid: Inventory of Existing approaches, IUU
- Steps taken
 - 4 Conference calls
 - 12 topics identified during brainstorming
 - Narrowing field of issues for further development



Given existing resources, what gaps exist?



Legal Frameworks for MPA Enforcement in the Caribbean: Challenges and Opportunities

Revised ed. June 2015


















Existing Resources, Best Practices





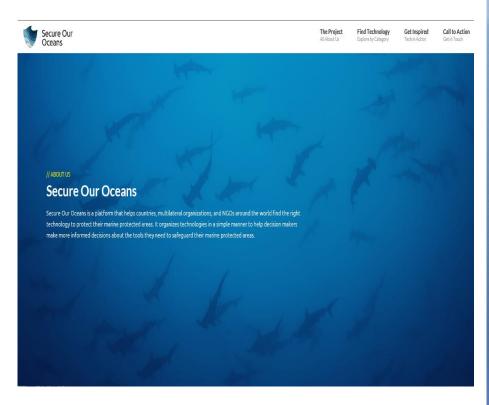



Working Group Priority Issues*

- Charting/E-Nav for high-hazard reefs
- Community Management:
 - SMART- Maritime Control & Surveillance
 - "Neighborhood Watch"
- Focus Areas- USCRTF Planning Pulse Ops
- Training and Lessons Learned
 - Community of Practice
 - Circuit Rider/Trainer
 - * As interpreted by Convenor



Recent Releases







SMART software: Spatial Monitoring & Reporting Tool

Home Materials SMART Partnership Download SMART Support/Training Get Involved Donate Forum Contact Us

What is SMART?

The Spatial Monitoring and Reporting Tool (SMART) is a new and improved tool for measuring, evaluating and improving the effectiveness of wildlife law enforcement patrols and site-based conservation activities. SMART was started by a diverse group of conservation practitioners who understood the needs of front-line enforcement and who recognized the day-to-day difficulties faced by many conservation managers across the world: operating on thinly stretched resources in the face of escalating threats to biodiversity. SMART recognizes the power of information and importance of accountability in directing resources to where they are most needed. SMART isnt owned by any one individual or organization: its free and available to the whole conservation community. Learn more about the importance of a SMART approach to conservation.

SMART is much more than data collection tool it is a suite of best practices developed by the people who use them and designed to help protected area and wildlife managers better plan, evaluate and implement their activities and to promote good governance. Learn more about how SMART can work for you or your agency. SMART includes a desktop application, training and implementation manuals, web-based training materials, standardized protocols and an active and growing community of users and conservation practitioners who can share experiences and have a say in improving and sustaining SMART over the long-term. Learn how your organization can get SMARTer and join the community.



Home Materials SMART Partnership Download SMART Support/Training Get Involved Donate Forum Contact

What can SMART do for you?

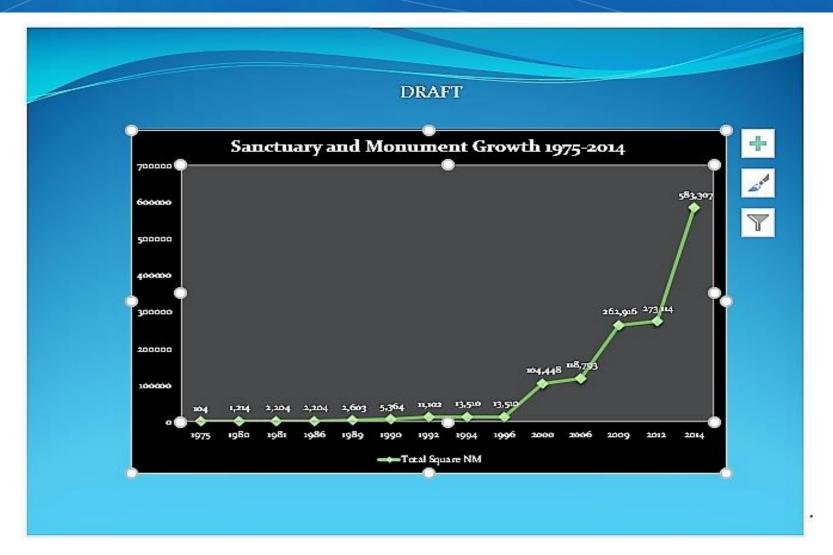
SMART uses a bottom-up approach - starting at the protected area or conservation site. Any agency, group or individual either directly engaged in, supporting or responsible for biodiversity conservation can use SMART. The SMART logic works like this:

- · SMART motivates rangers, by using data on poaching encounters and other illegal activities, collected by them on patrols.
- SMART empowers protected area managers by converting patrol data and intelligence into useful information about poaching
 and helping to plan a strategic response.
- SMART promotes accountability and good governance by providing clear and standardized measures of progress of law enforcement efforts in addressing poaching.
- SMART is driven by local management needs and can be used by front-line enforcement staff to ensure information goes to
 where it is needed most urgently.
- SMART is scalable across a broad range of conservation contexts, from community rangers to park guards, from wildlife
 management zones to strictly protected areas and from terrestrial to marine systems.
- SMART uses a standardized approach to data collection, enabling meta-analysis at all levels from protected area networks, to regional species assessments and global evaluations.
- · SMART is compatible with databases from existing monitoring systems such as MIST or Cybertracker.
- SMART represents a dynamic and global community of users, trainers, developers, scientists and conservation practitioners who are committed to improving site-based conservation effectiveness.

Copyright 2010-2016 by North Carolina Zoological Park on behalf of the SMART Collaboration



Paper Parks and Maritime Governance





Backup 1

